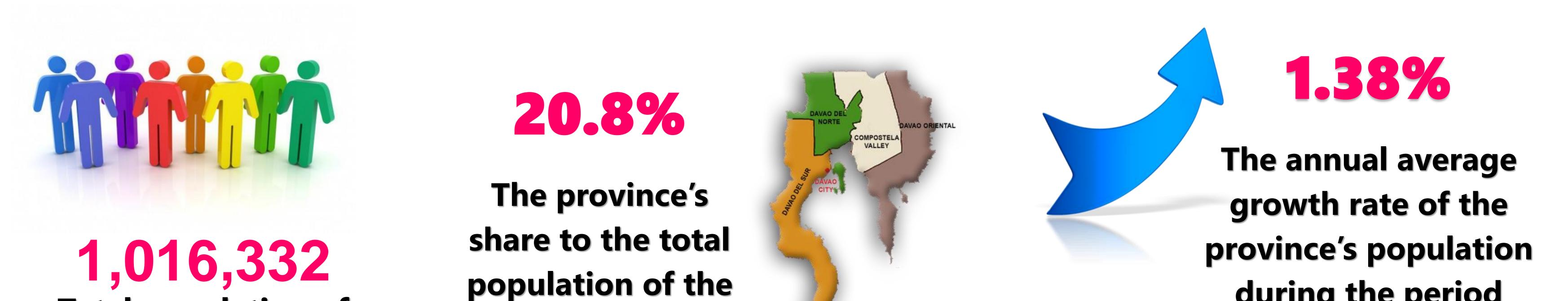
DAVAO DEL NORTE TOTAL POPULATION

Based on the Results of the 2015 Census of Population



Total population of Davao del Norte as of August 1, 2015

City/Municipalities	Total Population
City Of Tagum (Capital)	259,444
City Of Panabo	184,599
Santo Tomas	118,750
Island Garden City of Samal	104,123
Kapalong	76,334
Carmen	74,679
Asuncion (Saug)	59,322
New Corella	54,844
Braulio E. Dujali	30,104
Talaingod	27,482
San Isidro	26,651

region



The ratio of the province population that is residing in **City of Tagum**

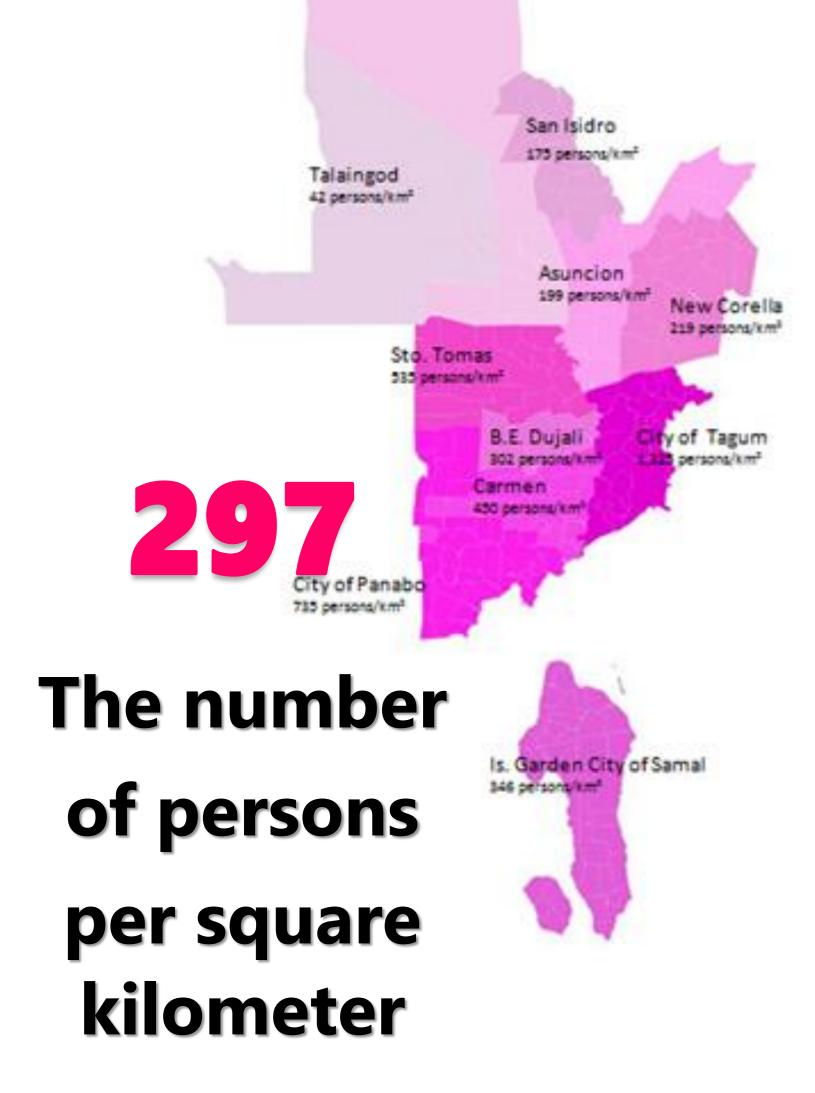
during the period 2010 to 2015

50.8

The number of years the region's population will double if the current population growth rate of



Kapalong 92 persons/km²





21

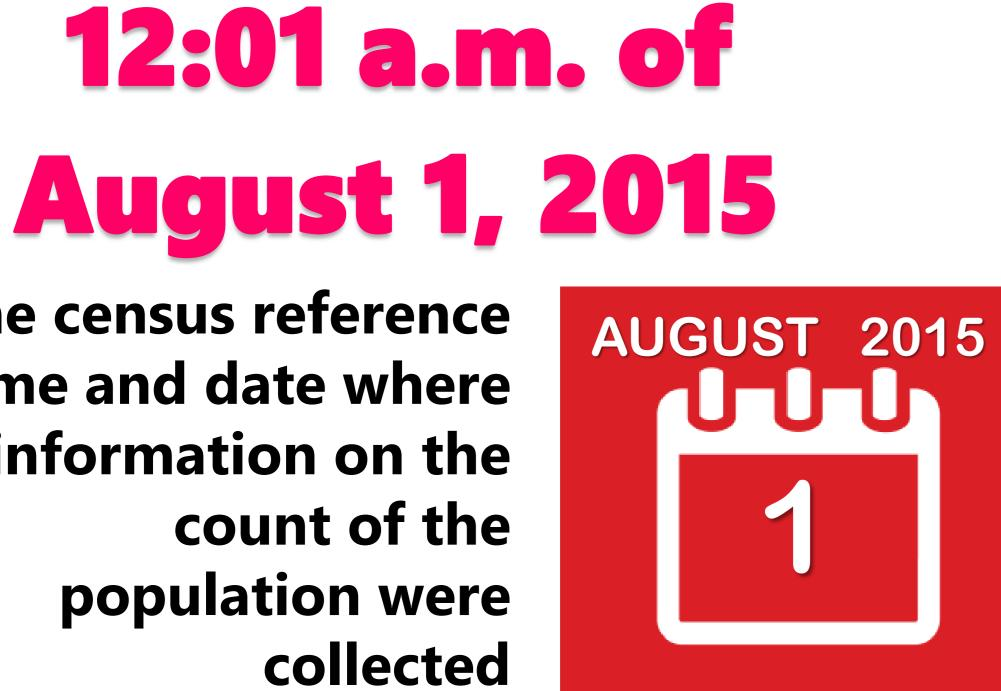
The increase in the number of persons per square kilometer compared to 2010 population density

the region continues



*Source: Land Management Bureau, Department of **Environment and Natural Resources**









The census reference time and date where the information on the



The number of times Census of Population was undertaken in the country since 1903

Signed by President Benigno S. Aquino III on May 18, 2016 declaring as official for all purposes the population counts by province, city/municipality, and barangay, based on the **POPCEN 2015**



REPUBLIC OF THE PHILIPPINES PHILIPPINE STATISTICS AUTHORITY Davao del Norte Provincial Statistical office

3/F F.A. Laingo Development Corp. Bldg., Bonifacio St. Cor. Quezon St., City of Tagum, Davao del Norte •Telephone Number: (084) 655-9599 • Telefax : (084) 655-9600; (084) 655-9605 • E-mail Address: <u>psadvon@gmail.com</u>

TABLE 1. Total Population, Land Area, and Population Density ofDavao del Norte by City/Municipality: 2015

City/Municipality	Total Population	Land Area (square kilometers)	Population Density (persons per square kilometer)
Davao del Norte	1,016,332	3,422.61	297
Asuncion	59,322	297.39	199
Braulio E. Dujali	30,104	99.76	302
Carmen	74,679	166.00	450
Kapalong	76,334	830.01	92
New Corella	54,844	250.00	219
San Isidro	26,651	152.49	175
Santo Tomas	118,750	221.80	535
Talaingod	27,482	656.83	42
City of Panabo	184,599	251.23	735
Island Garden City of Samal	104,123	301.30	346
City of Tagum (Capital)	259,444	195.80	1,325

Notes:

Land area was based on cadastral survey (certified and provided to the Department of Budget and Management) from the Land Management Bureau, Department of Environment and Natural Resources.

Estimated land area (certified and provided to the Department of Budget and Management) from the Land Management Bureau, Department of Environment and Natural Resources.

USES AND IMPORTANCE OF CENSUS DATA



 Formulation of policies and programs for the delivery of basic services
 Allocation of resources and revenues
 Creation/conversion of congressional districts and local government units

BUSINESS AND INDUSTRY

 Determination of consumer demands and supply of labor for production of goods



RESEARCH AND ACADEMIC INSTITUTIONS

- Conduct of
 researches on
- and services
- Identification of business sites for
 - establishing business
 - sites

population and disciplines

Sources: Philippine Statistics Authority, 2000 and 2010 Census of Population and Housing, and 2015 Census of Population and Land Management Bureau, Department of Environment and Natural Resources



REPUBLIC OF THE PHILIPPINES
PHILIPPINE STATISTICS AUTHORITY
DAVAO DEL NORTE PROVINCIAL STATISTICAL OFFICE

3/F F.A. Laingo Development Corp. Bldg., Bonifacio St. Cor. Quezon St., City of Tagum, Davao del Norte • Telephone Number: (084) 655-9599 • Telefax : (084) 655-9600; (084) 655-9605 • E-mail Address: psadvon@gmail.com